OTAY RANCH VILLAGE 8 EAST General Development Plan Amendment Report

GDP22-0002

December 2023

PREPARED FOR:

HOMEFED OTAY LAND II, LLC 1903 Wright Place, Suite 220 Carlsbad, CA 92008

| Adopted | |
|-------------------|--|
| By Resolution No. | |

PREPARED BY:

RH Consulting Group, LLC Contact: Ranie Hunter Ranie@RHConsultingGroup.com 619-823-1494

PAGE LEFT BLANK INTENTIONALLY

I. Introduction & Background

The Village 8 (Village 8 West and Village 8 East) portion of Otay Ranch ("Project Area") was originally entitled when the Otay Ranch General Development Plan (GDP)/Otay Subregional Plan (SRP) was adopted by the Chula Vista City Council and San Diego County Board of Supervisors in 1993. The GDP designated Village 8 an Urban Village.

In 2014, the Chula Vista City Council approved the Village 8 East Sectional Planning Area (SPA) Plan (Resolution No. 2014-235), Tentative Map (CVT No. 13-03) (Resolution No. 2014-238) and associated amendments to the Chula Vista General Plan (CVGP) and GDP. On February 18, 2020, an amendment to the Village 8 East SPA Plan (Resolution No. 2020-236) and Tentative Map (Resolution No. 2020-237) were approved by the Chula Vista City Council. This amendment transferred 284 multi-familly units from Village 8 East to Village 8 West, reducing the authorized units in Village 8 East from 3,590 to 3,276. HomeFed Otay Land II, LLC (Applicant) is proposing amendments to the Village 8 East land uses and other associated changes which necessitate amendments to the GDP, including the following:

- Modify the limits of the area south of Main Street designated Mixed Use "MU"
- Eliminate Medium Residential land uses
- Designate Medium High Residential" land uses
- Shift school and neighborhood park locations to the west
- Rename Otay Valley Road to La Media Parkway and reflect revised alignment
- Change "Pedestrian Bridge" to "Multi-Modal Bridge" to accommodate neighborhood electric vehicles, bicycles and pedestrians
- Update GDP-level statistics to reflect residential density changes

Amendments to the Otay Ranch GDP, Part II The Plan, are necessary to implement the proposed land use changes described in more detail below and reflected in the amended Village 8 East SPA Plan and the Village 8 East Tentative Map (CVT No. 22-0005). In addition to proposed text changes to GDP pages II-107-110, the following list represents proposed GDP Revisions to Tables and Exhibits:

The following GDP Tables revised to reflect updated land use statistics for the eastern portion of Village 8Exhibit 18a: Overall Project Summary

Exhibit 19: Otay Valley Parcel Land Use Table

Exhibit 52: Village 8 Land Use Table

The following GDP Exhibits revised to reflect updated land uses within the eastern portion of Village 8:

Exhibit 18b: Otay Ranch GDP/SRP Land Use

Exhibit 20: Otay Valley Land Use Map

Exhibit 25: Otay Ranch Villages Types and Rural Estate Exhibit 26: Commercial, Industrial and Business Sites Exhibit 53: Village 8 Land Use Plan Exhibit 96: Otay Valley Parcel Park and Trail Map

PROPOSED OTAY RANCH GENERAL DEVELOPMENT PLAN AMENDMENTS (SHOWN IN REDLINE TEXT)

Otay Ranch



General Development Plan

City of Chula Vista General Development Plan

County of San Diego Otay Subregional Plan, Vol 2

Adopted October 28, 1993

Amended June 4, 1996 Amended November 10, 1998 Amended October 23, 2001 Amended October 11, 2005 Amended May 23, 2006 Amended January 24, 2012 Amended April 03, 2012 Amended February 26, 2013 Amended June 04, 2013 Amended November 04, 2014 Amended December 02, 2014 Amended May 26, 2015 Amended December 6, 2016 Amended December 13, 2018 Amended June 18, 2019 Amended February 18, 2020 Amended June 15, 2021



Part II The Plan

Otay Ranch General Development Plan





Exhibit 18a - Overall Project Summary Table (Proposed) GDP Part II, Page II-14

| Overall Project Summary | | | | | | | | | | | | | | | |
|-----------------------------------|------------------|------------------|--------|--------------------|-------|----------------|---------------------|-------|--------|-------|-------|----------------------|----------------|--------------|--------------------|
| | D | welling Un | its | Acreage | | | | | | | | | | Approx. | |
| Parcel | SF | MF | Total | Res. | Park | CPF | Sch | C'ml. | Office | Ind. | Uni. | Open Sp. | Art. | Total Ac. | Pop. |
| Otay Valley Parcel | 10,685 9,742 | 24,226 25,169 | 34,911 | 3,224.7 3,240.3 | 251.5 | 104.1 101.1 | 210. <u>5</u> 9 | 201.6 | - | 412.6 | 267.7 | 4.055.2 4.060.4 | 698.6 700.3 | 9.449.4 | 100,076 99,336 |
| Proctor Valley Parcel | 2,631 | 1,558 | 4,189 | 1,885.4 | 12.5 | 17.1 | 10.0 | 252.0 | - | ÷ | = | 5,656.7 | 61.3 | 7,895 | 12,391 |
| San Ysidro Mountains Parcel | <i>77</i> 9 | i= | 779 | 1,499.8 | 3.4 | 2.3 | 10.0 | 3.3 | - | - | - | 4,036.2 | | 5,555 | 2,494 |
| Total: | 14,095 13,152 | 25,785 26,727 | 39,879 | 6,609.9 6,625.5 | 267.4 | 123.5 120.5 | 230. 0 5 | 456.9 | | 412.6 | 267.7 | 13,748.1 13,753.3 | 759.9 761.6 | 22,899.4 | 114,961 114,221 |

Exhibit 18a - Overall Project Summary Table (Proposed) GDP Part II, Page II-14

a. Otay Valley Parcel

The Otay Valley Parcel is the most urban of the three Otay Ranch parcels. The land use plan provides continuity to adjacent developed areas, while creating a unique character. At build-out, this parcel will provide a maximum¹ of 34,61134,911 dwelling units, accommodating approximately 99,33699,336 residents.

The major components of the land use plan for the Otay Valley Parcel include:

- o Ten urban villages, with village cores which include mixed use areas, neighborhood parks, and elementary schools.
- A circulation system which includes a planned highway (SR-125), Transit routes, and a system of regional arterials.
- A pedestrian trail system that features a network of trails for walking, bicycles, equestrian travel and potential use of lowspeed/neighborhood vehicles utilizing facilities such as neighborhood paseos, the "village pathway", pedestrian bridges and regional trails providing linkages to the Otay Ranch Village Greenway and the Chula Vista Greenbelt.
- o Highest intensity uses along SR-125, including the EUC, more intense urban villages, and freeway commercial areas.
- o Industrial uses on the western edge adjacent to existing business park uses and the Otay Landfill, and at the southern edge adjacent to planned industrial uses on the Otay Mesa.
- A university site located on the southeastern portion of the parcel, south of Hunte Parkway, adjacent to Villages Nine and Ten.
- The Eastern Urban Center with regional services and activities, and the highest residential intensities.
- The Otay Valley Regional Park (a portion of the overall regional park currently being planned for the entire length of the Otay River Valley).
- The Otay Valley Parcel land use table below shows the distribution of land use categories.

Page 8

The DU number reflects all residential development on the Otay Valley Parcel excluding the University/RTP site, however, a portion of Village Nine and Village Ten have a secondary land use designation of residential which are not included in the maximum DU.

| | Otay Valley Parcel (Proposed) | | | | | | | | | | | | | | | |
|---|---|--------------------------------|----------------------------------|--------|--------------------|--------|--------------------|-------------------------|-------|------------------|------------------|-------|--------------------------|----------------------------------|----------------------------------|-------------------|
| | | D | welling U | nits | | | | | | Acreage | | | | | | Approx. |
| | Village | SF | MF | Total | Res. | Park | CPF | Sch | C'ml. | Ofc. | Ind. | Uni. | Open Sp. | Art. | Total | Pop. |
| | Village 1 | 2,454 | 1,522 | 3,976 | 703.2 | 23.1 | 13.4 | 10.0 | 6.3 | - | - | - | 264.8 | 46.5 | 1,067.3 | 11,734 |
| | Village 2 | 604 | 3,941 | 4,545 | 346.0 | 24.0 | 12.6 | 19.8 | +- | - | 82.5 | - | 226.3 | 63.5 | 774.7 | 14,726 |
| | Village 3 | 769 | 869 | 1,638 | 169.5 | 8.1 | 2.7 | 8.3 | + | - | 29.3 | = | 129.5 | 21.0 | 368.4 | 5,308 |
| | Village 4 | 176 | 277 | 453 | 68.3 | 56.8 | 1.8 | = | = | = | 122 | - | 233.4 | 11.4 | 371.8 | 1,296 |
| | Village 5 | 1,263 | 1,550 | 2,813 | 370.7 | 16.6 | 11.3 | 10.0 | 2.0 | - | | - | 70.4 | 15.4 | 496.4 | 7,995 |
| | Village 6 | 941 | 1,497 | 2,438 | 282.0 | 7.6 | 13.7 | 10.0 | *** | | 1.71 | = | 22.0 | 58.3 | 393.6 | 6,830 |
| | Village 7 | 1,008 | 448 | 1,456 | 234.3 | 9.3 | 6.3 | 60.0 | 7.2 | - | - | - | 38.8 | 17.1 | 373.0 | 4,369 |
| | Village 8 | 1,504 <u>561</u> | 4,106 <u>5,049</u> | 5,610 | 374.2 369.8 | 30.7 | 9.7 6.7 | 21.9 22.4 | *+ | 1 | :- | - | -55.5 60.7 | 44. 7 0 | 536.7 <u>534.3</u> | 15,584 14,844 |
| , | Village 9 | 266 | 3,693 | 3,949 | 177.4 | 27.5 | 5.0 | 19.8 | * | - | 78 | | 6.8 | 26.1 | 252.6 | 10,413 |
| | Planning Area 10 (University/RTP) | - | - | 2 | æ | _ | 11.6**** | <u> </u> | - | ~ | 85.0 | 267.7 | - | ~ | 364.3 | ú |
| | Portion of Planning Area 10 (University/RTP) Alternative** | 359 | 306 | 665 | 94.9 | 11.2 | 2.7 | 9.2 | 3.0 | ÷ | | - | 38.5 | 10.3 | 169.8 | 1,929 |
| | Village 10 | 695 | 1,045 | 1,740 | 113.1 | 7.6 | 4.3 | 9.2 | - | - | (- 1 | - | 16.5 | - | 150.7 | 5,010 |
| | Village 11 | 1,005 | 1,385 | 2,390 | 306.7 | 10.0 | 9.4 | 35.0 | 10.0 | = | 12 | - | 51.4 | 66.5 | 489.0 | 6,749 |
| | Planning Area 12 | = | 3,893 | 3,893 | 99.3 | 30.25 | 13.94 | 6.0 | 161.1 | - | 15. | = | 2.8 | 71.0 | 376.1 | 10,062 |
| | Planning Area 18 | (-) | 8 | H | Ë | | H | - | ä | | 215.8 | ÷ | = | Ē | 215.8 | H |
| | Planning Area 20 | - | - | - | - | | - | - | 15.0 | - | X=0 | - | 188.0 | 6.0 | 209.0 | - |
| . | Open Space++ | - | - | - | - | - | - | - | - | - | | - | 2,729.4 | 1000 | 2,729.4 | - |
| | SR-125 | :=: | - | - | - | - | | | = | - | - | - | - | 182.0 184.4 | 182.0 184.4 | - |
| ' | Public | | - | - | - | - | - | | - | | | - | 19.6 | - | 19.6 | - |
| | Arterial | - | - | - | - | - | - | - | - | - | | - | - | 69.1 | 69.1 | - |
| | Total | 10,685 9,742 | 24,226 25,169 | 34,911 | 3,244.7 3,240.3 | 251.55 | 104.1 101.1 | 210. 0 5 | 201.6 | s a t | 412.6 | 267.7 | 4,055.2 4,060.4 | 698.6 <u>700.3</u> | 9,449.4 | 100,076 99,336 |

⁺ Commercial development may occur vertically or horizontally within Village 2 (up to 130,000 square feet), Village 3 (20,000 square feet), Village 8 East (20,000 square feet); therefore, actual acreage within each land use will be determined at final map.

Exhibit 19 Otay Valley Parcel Land Use Table (Proposed) GDP Part II, Page II-19

^{*1,800,000} square feet of commercial may occur vertically or horizontally within Village 8 West and Village 9; therefore, actual acreage within each land use will be determined at final map.

^{**} Portion of University/Village 9 has a primary land use designation of University and a secondary land use of residential. The secondary land use is not included in the total.

^{***} Commercial included as component of residential acreage.

^{****11.6-}acre SDG&E substation.

⁺⁺ Open Space includes open space preserve, undevelopable land, streets, and right-of-way.

8. Village Eight

a. Village Eight Setting

Village Eight is comprised of approximately <u>536-534</u> acres located in the southern portion of the Otay Valley Parcel, northwest of the proposed interchange with SR-125 and Otay Valley Road. The site is located north of the Otay River Valley.

Open Space and Habitat: Village Eight is located near two open space resources: Rock Mountain to the west, and the bluffs abutting the Otay River Valley to the south.

Land Use: Village Eight is located adjacent to the Otay River Valley to the south. An existing water reservoir is located on an out-parcel in the western portion of the village. Planned SR-125 forms the eastern village edge.

Visual: Scenic values extend along La Media Road, an open space scenic corridor. The village contains views to Rock Mountain, and the Otay River Valley, and more distant views of the San Ysidro Mountains to the east.

Relationship to Other Otay Ranch Villages: Village Eight is located next to Village Seven to the north, and Village Four to the west. Village Four, a low-density village, may have a close relationship with Village Eight to secure services, beyond those provided within its small village core.

b. Village Eight Description

Village Eight is an Urban Village. Urban Villages are adjacent to existing urban development and are planned for transitoriented development with higher densities and mixed uses in the village cores. Village Eight includes two separate development areas, Village Eight West and Village Eight East.

Village Eight West consists of:

- □ 561 single-family residential units
- □ 1,773 multi-family residential units
- ☐ Build-out population of approximately 6,425
- ☐ A Town Center area containing:
 - 300,000 square feet of commercial uses (mixed with residential and may occur horizontally or vertically)
 - A community park
 - A community purpose facility
 - · A transit stop
 - · An elementary school
 - · Multi-family residential (mixed with commercial)
 - Affordable Housing

Village Eight East Consists of:

- ☐ A maximum of 943 single family residential units
- □ A maximum of 2,3333,276 multi-family residential units
- ☐ Build-out population of approximately 9,1598,419
- ☐ A village core area containing:
 - Commercial uses
 - Public and community purpose facilities
 - A transit stop
 - An elementary school
 - Multi-family residential
 - Affordable Housing
 - Neighborhood Park

| | | | | | Villa | age Eigh | t (Wes | it) | | | | | | |
|-------------------------------|--------------------------|----------------------------------|---------------------------|--------------------------|----------------------------------|------------------------|------------------------|--------------------------|----------------|------|-------------------------------------|--------------------------|----------------------------|--------------------------|
| 274205.00h | | Dwellin | g Units | | - | | | L | Acreage | | | | | Approx. |
| Use | SF | MF | Total | Dens | Res. | Park | CPF | Sch. | C'ml. | Ind. | Open Sp. | Art. | Total | Pop. |
| LMV | 328 | | 328 | 5.1 | 64.6 | | | | | | | | 64.6 | 1,092 |
| M | 233 | | 233 | 8.7 | 26.7 | 5.5 | | | | | | | 32.2 | 776 |
| TC | | 1,210 | 1,210 | 28.3 | 42.7 | 17.9 | | | * | | | | 60.6 | 3,121 |
| МН | | 563 | 563 | 11.8 | 47.6 | | 5.5 | 11.1 | | | | | 64.2 | 1,452 |
| OTHER | | | | | | | | | | | 44.3 | 34.8 | 79.1 | |
| VILLAGE 8 WEST SUBTOTAL | 561 | 1,773 | 2,334 | 12.9 | 181.6 | 23.4 | 5.5 | 11.1 | * | | 44.3 | 34.8 | 300.7 | 6,42 |
| | | | | | Vil | l <mark>age Eig</mark> | ht (Eas | st) | | | | | | |
| | | Dwellin | g Units | | | | | 1 | Acreage | | | | | Approx. Pop. |
| Use | SF | MF | Total | Dens | Res. | Park ⁺⁺ | CPF | Sch. | C'ml. | Ind. | Open Sp. | Art. | Total | |
| М <u>Н</u> | 943 | 1,664 | 943 1,664 | 7.2 11.9 | 130.5 139.7 | | 1.6 | | | | | 8 | 132.1 139.7 | 3,14 4,27 |
| <u>H</u> | | 264 | 264 | | | | | 11.3 | | | | | 11.3 | 67 |
| MU | | 2,333 1,348 | 2,333 1,348 | 37.6 27.6 | 62.1 48.5 | 7.3 | 2.6 | 10.8 | e] | | | | 82.8 55.8 | -6,01 3,46 |
| OTHER | | | | | | | 1.2 | | | | 11. 2 16.4 | 9.9 9.2 | 21.1 26.8 | |
| VILLAGE 8 EAST SUBTOTAL | 943 0 | 2,333 <u>3,276</u> | 3,276 | 17.0 18.3 | 192.6 <u>188.2</u> | 7.3 | 4.2 1.2 | 10.8 11.3 | + | | 11.2 16.4 | 9.9 9.2 | 236.0 233.6 | 9,15 8,41 |
| VILLAGE 8 TOTAL | -1,504 561 | -4 ,106 5,049 | 5,610 | -15.0 15.2 | 374.2 369.8 | 30.7 | -9.7 6.7 | -21.9 22.4 | *+ | | -55.5 60.7 | -44.7 44.0 | -536.7 534.3 | -15,5 8 |

^{* 300,000} Square feet of commercial may occur vertically or horizontally; therefore, actual acreage may vary

Exhibit 52 Village Eight Land Use Table

Adopted October 28, 1993 Proposed Amendment September 2023 Page II - 108

^{† 20,000} Square feet of commercial may occur vertically or horizontally; therefore, actual acreage may vary.

+** Part of park acreage requirements have been allocated to community parks. Actual park size to be determined at the SPA level. Park acreage based on ratio of 3.0 acres per 1000 persons.

c. Village Eight Policies

Village Character Policies:

- ☐ The village character should be guided by the following qualities:
 - Location adjacent to Otay River Valley.
 - Linkage and compatibility with Villages Four, and Seven and Nine.
 - Views to Rock Mountain, the Otay River Valley and the mountains to the east.
- □ Land use designs shall consider the overall natural landform and generally slope down toward the Otay River Valley.

Village Core Policies:

- Although Village Eight is not located along the Bus Rapid Transit route, it is to be planned as transit ready. A transit stop shall be approximately located at the SPA level and will be conditioned for dedication at the Tentative Map level.
- Village Eight will provide some commercial and public services to the low-density residential neighborhood (Village Four) to the west.

Parks and Open Space Policies:

Application of the 3 acres per 1,000 residents standard would result in the development of 46.8 acres of local parks in Village Eight. Of this amount, 19.8 acres is required by Village 8 West. To satisfy this requirement, 23.4 acres of neighborhood parks/town square are planned. The excess park acreage will be allocated to the provision of parks related to Village Nine overall park acreage obligation.

Village 8 East requires 27.426.5 acres of local parks. To satisfy this requirement, a 5.57.3-acre neighborhood park and 2.8 acre town square park areis planned. The remaining park acreage will be achieved in either the Village Four Otay Ranch Community Park or Active Recreation in South [Planning Area 20 immediately south of Village Eight to satisfy the demand created by Villages Three, Eight East and Ten.

The following policies shall guide the design of parks and open spaces in Village Eight:

- □ Natural open space areas adjacent to the Otay River Valley identified on the GDP/SRP Land Use Map shall be preserved outside of individual private lots. Natural open space character along the canyon will be defined in the Overall Ranch Design Plan and further refined in the Village Design Plan.
- □ Except in the <u>*Town Ceenter or Village Core</u>, setbacks and landscaping shall be provided along major roads in keeping with open space scenic corridor guidelines in the Overall Ranch Design Plan (requirements set forth in Section E, Implementation).

| Отау ка | ncn C | iDP/ | SRP | Part II | |
|---------|-------|------|------|---------|--|
| extend | into | the | open | space | |

| prese | ines and grading shall not extend into the open space rve. |
|---------------------------------|--|
| | rillage edge shall be a landscaped buffer, providing a soft ition to the Otay Valley Regional Park. |
| | strian trails shall link the village to the Otay Valley onal Park. |
| | strian and bike path connections shall be provided from ge Four and Village Eight East to the town center. |
| Other Vi | llage Eight Policies: |
| | water reservoir site shall be appropriately screened and caped to minimize the impacts on nearby land uses. |
| Otay neigh perfo devel | isual impacts of development in areas adjacent to the River Valley shall be considered in the design of borhoods along this edge. A visual analysis shall be rmed at the SPA level to assess the visual impacts of opment adjacent to the Otay River Valley. The Overall h Design Plan will define the visual analysis requirements. |
| develo incluo guide | In guidelines which address the visual quality of copment adjacent to the Otay Valley Regional Park shall be ded in the Village Design Plan for Village Eight. These slines shall incorporate Ranch-wide guidelines established to Overall Ranch Design Plan. |

Exhibit 18b Otay Ranch GDP/SRP Land Use Map (Adopted 2020)

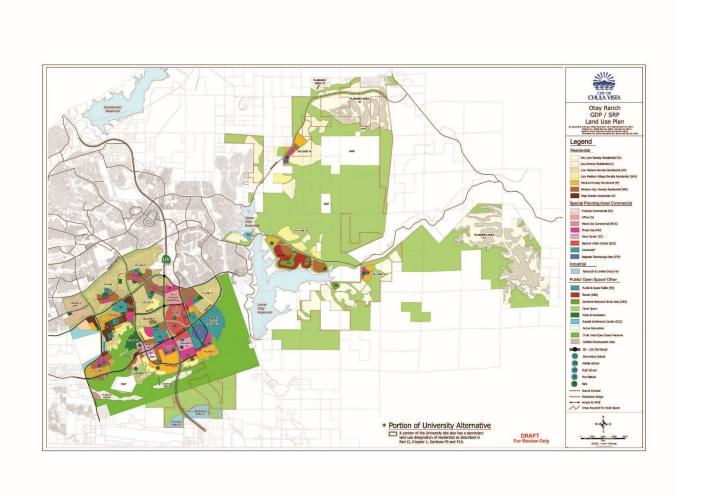


Exhibit 18b Otay Ranch GDP/SRP Land Use Map (Proposed)

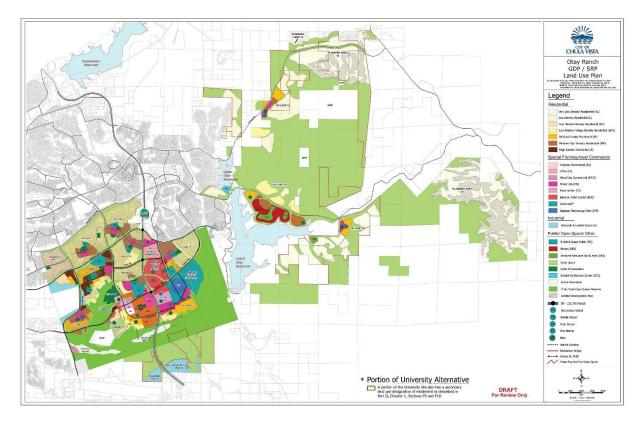


Exhibit 20 Otay Valley Parcel Land Use Map (Adopted 2020)

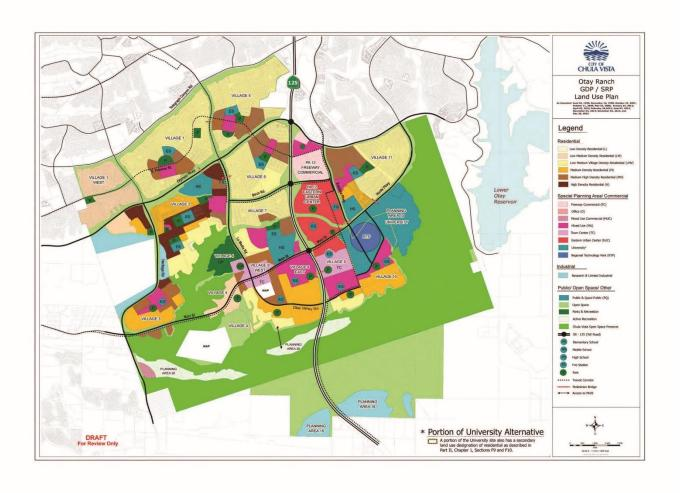


Exhibit 20 Otay Valley Parcel Land Use Map (Proposed)

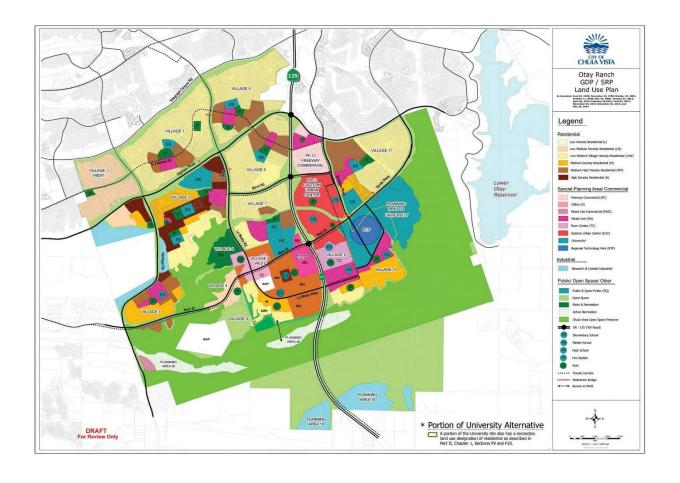


Exhibit 25 Otay Ranch Villages Types (Adopted 2020)

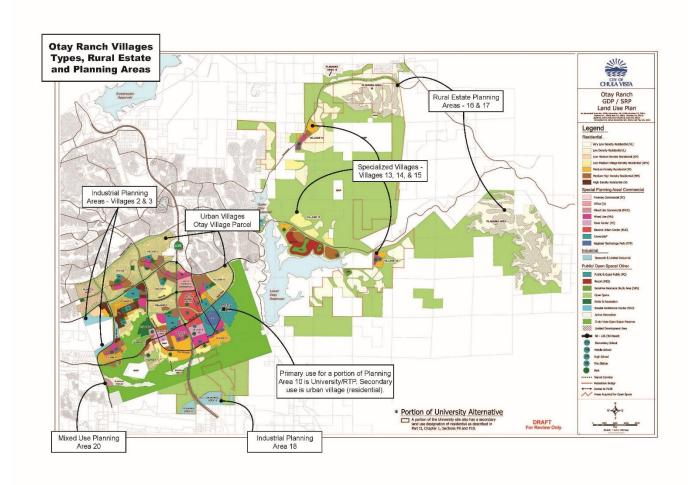
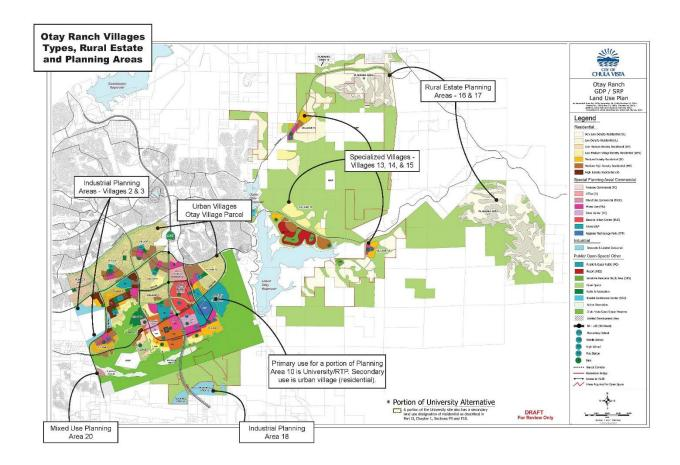


Exhibit 25 Otay Ranch Villages Types (Propos



ed)

Exhibit 25 Otay Ranch Commercial, Industrial, Business (Adopted 2020)

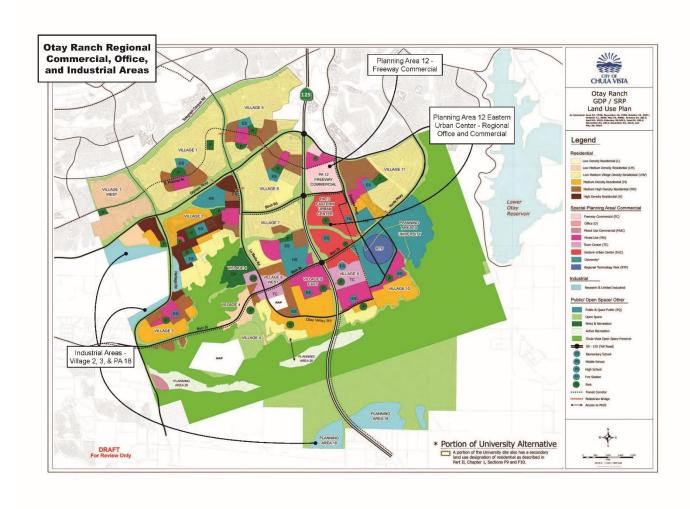


Exhibit 25 Otay Ranch Commercial, Industrial, Business (Proposed)

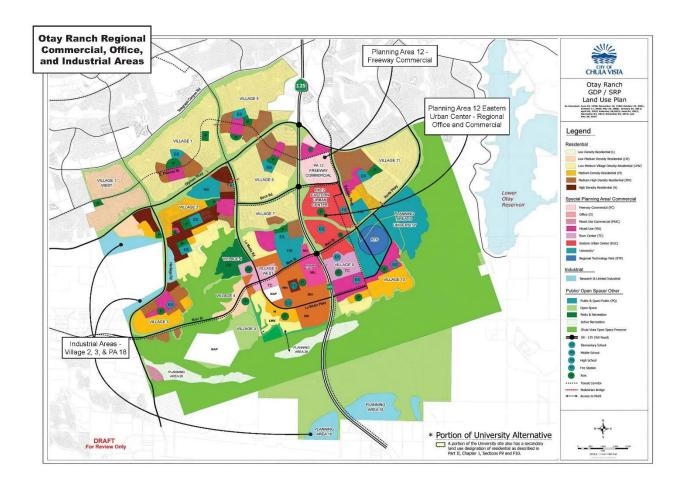


Exhibit 53 Village 8 East Land Use Map (Adopted 2020)

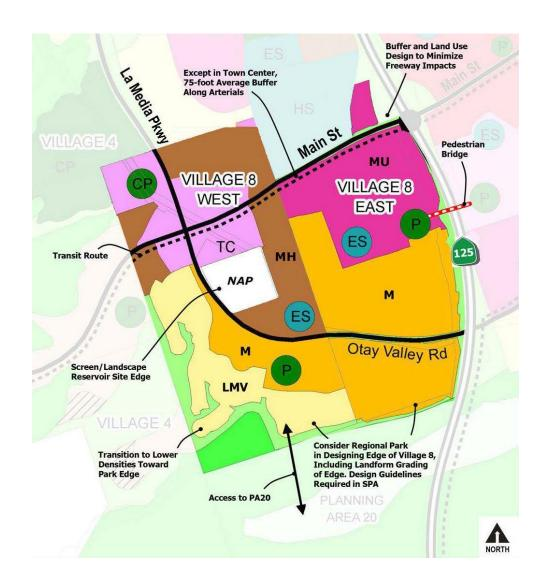


Exhibit 53 Village 8 East Land Use Map (Proposed)

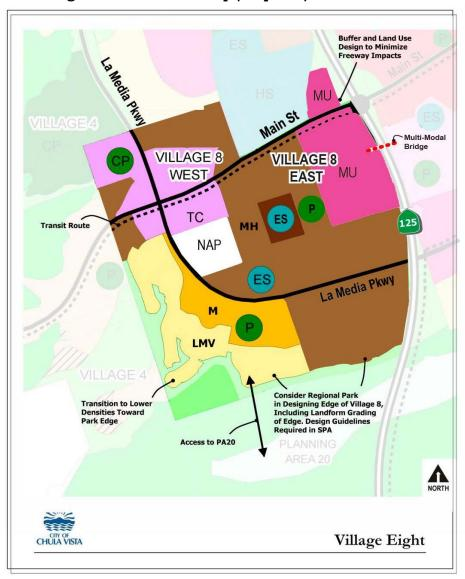


Exhibit 96 Otay Valley Parks Park and Trail Map (Adopted 2020)

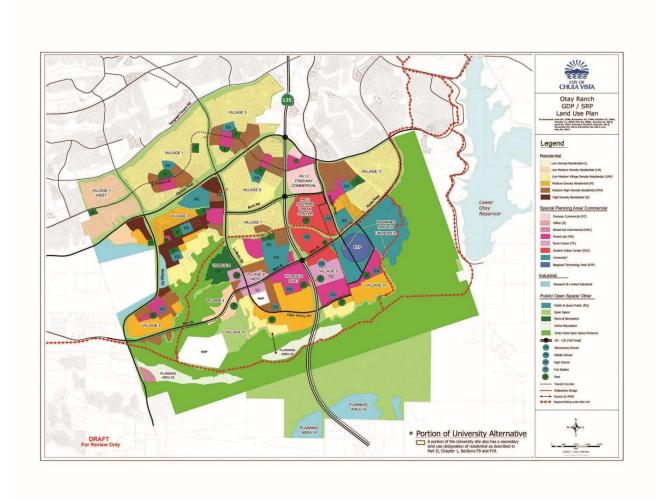


Exhibit 96 Otay Valley Parks Park and Trails Map (Proposed)

